
# **Corrective Action Report**

NDIC Site 1358-9 Dunn County, North Dakota

February 8, 2017
Terracon Project No. M1167113



# **Prepared for:**

NDIC Oil and Gas Division Bismarck, North Dakota

# Prepared by:

Terracon Consultants, Inc. West Fargo, North Dakota

terracon.com



Environmental Facilities Geotechnical Materials

# February 8, 2017



Mr. Cody VanderBusch Reclamation Specialist NDIC Oil and Gas Division 600 East Boulevard Avenue Dept. 405 Bismarck, ND 58505-0840 Office 701-328-8020 Cell 701-391-1959

Re: Corrective Action Report

NDIC Site 1358-9 –

S½SW¼, NE¼SW¼, NW¼SW¼ Less .12, .11, .23 & .43 Acres of S3-T144N-R97W

Dunn County, North Dakota

Terracon Project No. M1167113

Dear Mr. VanderBusch:

Terracon Consultants, Inc. (Terracon) is pleased to submit the enclosed Corrective Action Report (CAR) which summarizes sealing of three seismic boreholes. The boreholes had groundwater emanating along the annulus resulting in surface impacts to agricultural cropland southwest of Killdeer, Dunn County, North Dakota. Prior to proceeding with borehole sealing activities at the site, Terracon prepared a Corrective Action Plan (CAP) dated October 19, 2016, which was submitted to the North Dakota Industrial Commission (NDIC) Oil and Gas Division for review and approval. Terracon conducted the scope of services outlined in the CAP in general accordance with our Master Service Agreement (reference number 110.7-15-004) dated September 1, 2015 and your notice to proceed October 19, 2016.

Based on our oversight of the activities, the seismic boreholes have been sealed. Impacts to the site from borehole sealing activities have been repaired to minimize surficial impacts to cropland. Please refer to the report for details.

Terracon appreciates this opportunity to provide our services to NDIC Oil and Gas Division. Should you have questions or require additional information, please do not hesitate to contact our office.

Sincerely,

**Terracon Consultants, Inc.** 

Jacqueline M. Finck Staff Geologist Dan C. Nebel Approved Project Reviewer



Terracon Consultants, Inc. 860 9th Street NE, Unit K West Fargo, North Dakota 58078 P 701-282-9633 F 701-282-9635 terracon.com

# **TABLE OF CONTENTS**



1.0	INTRODUCTION	1
	1.1 Corrective Action	1
2.0	DISCUSSION	
	2.1 Seismic Borehole Sealing and Site Reclamation	
3.0	CONCLUSIONS	
4.0	RECOMMENDATIONS	3
5.0	STANDARD OF CARE	

# **APPENDIX A - EXHIBITS**

Exhibit 1 – Topographic Map Exhibit 2 – Site Diagram

# APPENDIX B – PHOTOLOG

# CORRECTIVE ACTION REPORT NDIC Site 1358-9

S½SW¼, NE¼SW¼, NW¼SW¼ Less .12, .11, .23 & .43 Acres of Sec. 3-T144N-R97W DUNN COUNTY, NORTH DAKOTA

Terracon Project No. M1167113 February 8, 2017

# 1.0 INTRODUCTION

The site is located in the south ½ of the southwest ¼ (SW¼), northeast ¼ of the southwest ¼, northwest ¼ of the southwest ¼ (SW¼) Less .12, .11, .23 & 43 Acres of Section 3 (Sec 3), Township 144 North (T144N), Range 97 West (R97W) near Killdeer, Dunn County, North Dakota. Terracon understood the site is located in on parcels of land owned by Mr. Monte Schmalz. An access agreement was obtained with the respective landowner.

### 1.1 Corrective Action

A CAP was prepared by Terracon dated October 19, 2016 to manage remediation activities and the sealing of the seismic boreholes. The CAP was approved by the NDIC on October 19, 2016. The CAP and general correspondence with NDIC proposed the following response actions:

- Based upon data obtained through visual site assessment, three abandoned seismic boreholes required sealing. Terracon would seal the abandoned boreholes in accordance with North Dakota Department of Health (NDDoH) water well abandonment guidelines outlined in Article 33-18 of the North Dakota Administrative Code (NDAC) by restoring, as far as possible, the geological conditions which existed before the boreholes were drilled.
- Each borehole would be made free of all loose material that could cause bridging during decommissioning by over-drilling using solid/hollow stem auger or air/mud rotary drilling techniques.
- If water is present, the water in the borehole will be disinfected to 100 parts per million (ppm) chlorine concentration. A 100 ppm chlorine concentration will require two pounds of laundry bleach or 1.2 pounds of calcium hypochlorite per one thousand gallons of water.
- Following completion of disinfecting activities, the borehole will be filled with an appropriate plugging material to a depth not less than three feet below grade surface. Neat cement or a cement/bentonite mixture may be used throughout the entire length of the borehole. Grout will be injected at the bottom of the hole using a pressure grouting technique or gravity-fed with a *tremie*' pipe forcing grout and fluids present upwards. This will be done in one continuous operation in such a fashion as to prevent voids or air pockets from forming; side-discharge *tremie*' pipe will be placed in the hole and slowly



pulled up as the grout reaches the bottom of the *tremie'* pipe. Concrete or topsoil will be used as a cap for the remainder of the borehole to the surface.

Cuttings from the drilling operations will be thin spread on the site.

# 2.0 DISCUSSION

# 2.1 Seismic Borehole Sealing and Site Reclamation

Terracon was on-site January 17, 2017 to complete sealing activities for the three seismic boreholes. Terracon was able to pinpoint the exact location of each borehole prior to sealing activities. Borehole 1358-9 (1) was over-drilled using mud rotary drilling technique to approximately 45 feet below grade surface (bgs), where bentonite from previous sealing activities was discovered and water stopped flowing to the surface. Sealing activities began by injecting grout into the bottom of borehole with a *tremie'* pipe, but the groundwater was flowing too fast for the grout to remain in place. Bentonite was then placed into the borehole via back-drilling, sealing the borehole. Terracon was able to observe bentonite from previous sealing activities at approximately 20 feet bgs in borings 1358-9 (2) and 1358-9 (3) using hollow stem auger techniques, stopping the flow of groundwater. Bentonite was then placed into the boreholes via back-drilling, sealing the boreholes. Please refer to the table below (Table 1) for details of each borehole. Approximate locations of each borehole can be found in Appendix A – Exhibit 2.

**Table1: Borehole Sealing Records** 

Borehole ID	Location	Latitude	Longitude	Date Completed	Sealing Material	Depth (ft)
1358-9 (1)	NW¼ of the SW¼ of S3- T144N-R97W	47.319443°	-102.967886°	1/17/2017	Bentonite Pellets	0-45
1358-9 (2)	NW¼ of the SW¼ of S3- T144N-R97W	47.319866°	-102.966081°	1/17/2017	Bentonite Pellets	0-20
1358-9 (3)	NE¼ of the SW¼ of S3- T144N-R97W	47.319593°	-102.963468°	1/17/2017	Bentonite Pellets	0-20

Terracon visited the site the day after sealing to verify the seismic boreholes were still sealed and groundwater was not emanating from the annulus of the borehole.

# 3.0 CONCLUSIONS

Terracon was able to identify bentonite from previous sealing activities using hollow stem auger techniques stopping the flow of groundwater. The three abandoned seismic boreholes were sealed by back-drilling bentonite into the boreholes, stopping groundwater from emanating from the annulus of the borehole. The depths ranged from approximately 20 to 45 feet bgs.

Corrective Action Report – NDIC Site 1358-9

NDIC Oil and Gas Division • Dunn County, North Dakota
February 7, 2016 • Terracon Project No. M1167113



# 4.0 RECOMMENDATIONS

Based on the results, Terracon recommends no further action for the site.

# 5.0 STANDARD OF CARE

Terracon's services were performed in a manner consistent with generally accepted practices of the profession undertaken in similar studies in the same geographical area during the same time. Terracon makes no warranties, either express or implied, regarding the findings, conclusions, or recommendations. Please note that Terracon does not warrant the work of laboratories, regulatory agencies, or other third parties supplying information used in the preparation of the report. These corrective action services were performed in accordance with the scope of work agreed with you, our client, as reflected in our Corrective Action Plan and were not restricted by ASTM E1903-11.

# **APPENDIX A - EXHIBITS**

Exhibit 1 – Topographic Map Exhibit 2 – Site Diagram

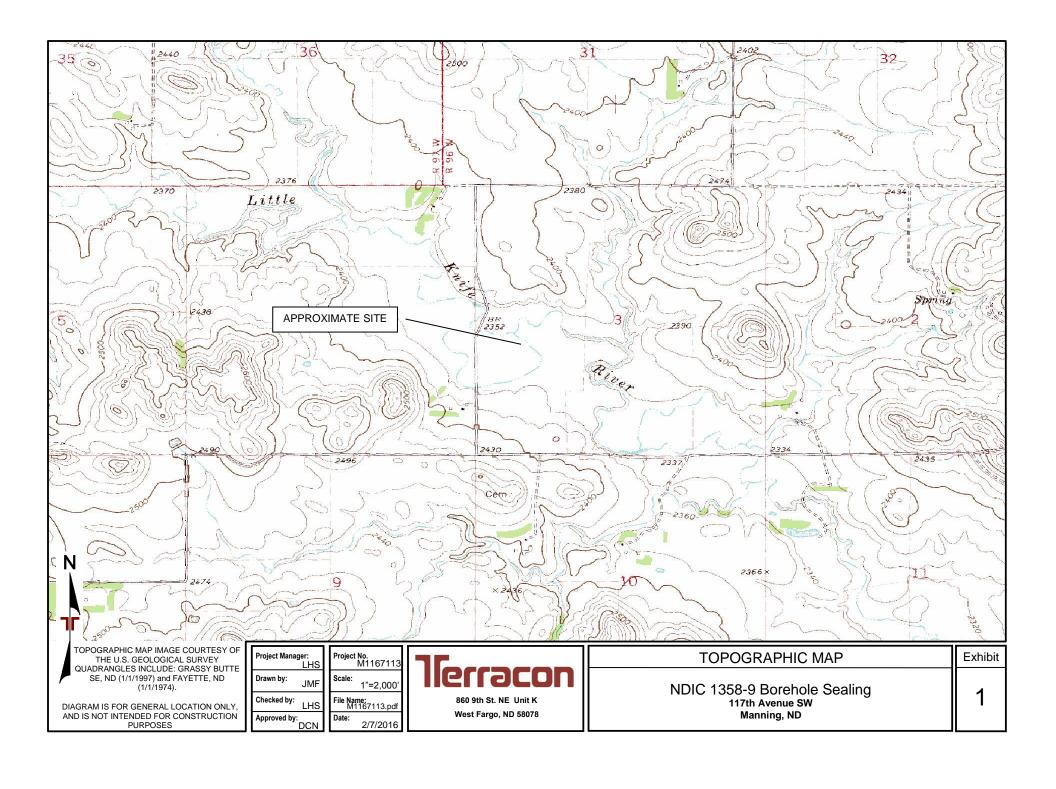




DIAGRAM IS FOR GENERAL LOCATION ONLY, AND IS NOT INTENDED FOR CONSTRUCTION PURPOSES

Drawn by:

JMF Checked by:

File Name: M1167113.pdf Approved by: DCN Date: 2/7/2016

860 9th St. NE Unit K West Fargo, ND 58078 NDIC 1358-9 Borehole Sealing 117th Avenue SW Manning, ND



Project Name: NDIC 1358-9 – Corrective Action Report Terracon Project No. M1167113

Date Photos Taken: 10/11/2016 and 1/18/2017





Photo #1 View of borehole 1358-9 (1).




**Photo #2** View of borehole 1358-9 (2).



View of borehole 1358-9 (3).



Photo #4 View of borehole 1358-9 (1).



**Photo #5** View east at the preparation of sealing borehole 1358-9 (1).



**Photo #6** View at borehole 1358-9 (1) – groundwater stopped flowing at approximately 45 feet bgs.

Project Name: NDIC 1358-9 – Corrective Action Report Terracon Project No. M1167113

Date Photos Taken: 10/11/2016 and 1/18/2017





Photo #7 Sealing completion at borehole 1358-9 (1).



**Photo #8** View of borehole 1358-9 (3).



**Photo #9** Sealing completion at borehole 1358-9 (3).




Photo #10 View of wiring wrapped around the auger from borehole 1358-9 (3).



Photo #11 View of borehole 1358-9 (2).



Photo #12 Sealing completion of borehole 1358-9 (2).



# **Department of Mineral Resources**

Lynn D. Helms - Director

### North Dakota Industrial Commission

www.dmr.nd.gov

July 25, 2014

To: N.D. County Emergency Managers

Re: N.D. Oil and Gas Division - Abandoned Oil and Gas Well Plugging and Site Reclamation Fund (AWPSRF)

The members of the North Dakota Industrial Commission - Department of Mineral Resources - Oil and Gas Division (OGD) appreciate your ongoing efforts regarding the protection of the people and environment of our great State.

As you may know, the mission of the OGD is to encourage and promote the development, production, and utilization of oil and gas in the State in such a manner as will prevent waste, maximize economic recovery, and fully protect the correlative rights of all owners to the end that the landowners, the royalty owners, the producers, and the general public realize the greatest possible good from these vital natural resources.

Keeping this mission in mind, the OGD has been managing the AWPSRF for over 30 years since its creation by the legislature in 1983. We have recently created a new program team, within the OGD, that is responsible to oversee the proper reclamation of these types of sites that *may result from the illegal dumping of oil-field waste*.

Most importantly, the fund was created and is sustained from oil and gas taxes, penalties from violations, and fees collected by the OGD. The fund is currently capped at \$75 million with \$5 million available per fiscal year. Funds are authorized from this fund to pay for projects in instances where no responsible party can be found.

It is important to understand that in order for the costs of a reclamation project to be eligible for reimbursement from AWPSRF, an OGD field inspector must be contacted prior to the conduct of any remedial activity and provided an opportunity to visit and evaluate the site. The OGD has contracted with an environmental services provider who can affect the proper assessment and reclamation of these types of sites at the direction of the OGD. Attached to this letter is the contact information for our field inspection staff and their respective offices and an AWPSRF Program review diagram that is used by the OGD to evaluate the suitability of cost reimbursement.

Additional information on new rules and regulations that have been implemented in order to reduce illegal dumping incidents can be found on the OGD website at: <a href="https://www.dmr.nd.gov/oilgas/">https://www.dmr.nd.gov/oilgas/</a>

Through the continued management of AWPSRF and the new rules that have been put forth by our Division we will continue to take positive and constructive steps to ensure responsible development and management of our States oil and gas resources.

Please feel free to contact our offices at any time if you have any questions about the AWPSRF program.

Respectfully,

N.D. Department of Mineral Resources:

J. anden

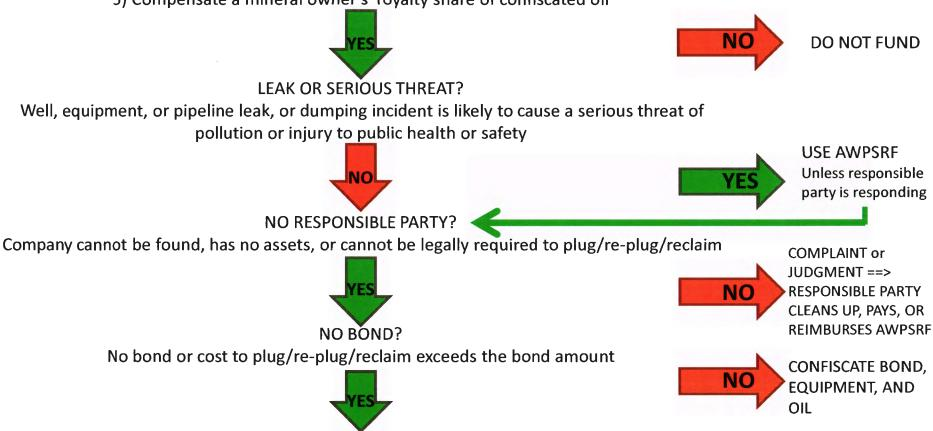
Fred J. Anderson

GeoTech Support Staff Officer

Funds Request / Complaint Investigation 43-02-03-54 / Discovery by Inspector / Spill Response



- 1) Plug an abandoned well
- 2) Reclaim an abandoned oil and gas or injection well site, saltwater disposal pit, drilling fluid pit, or access road put into service after 7/31/1983
- 3) Reclaim an oil and gas related pipeline or associated facility put into service after 7/31/1983
  4) Reclaim damage from an illegal dumping incident,
  - 5) Compensate a mineral owner's royalty share of confiscated oil




USE ABANDONED OIL AND GAS WELL PLUGGING AND SITE RECLAMATION FUND (AWPSRF)

# **North Dakota Industrial Commission**

# North Dakota Department of Mineral Resources

# North Dakota Oil & Gas Division

Lynn Helms Director



Bruce Hicks
Assistant Director

# Abandoned Oil and Gas Well Plugging and Site Reclamation Fund Program (AWPSRF)

# **Program Team Contacts:**

Cody Vanderbusch
Reclamation Supervisor
Bismarck
(701) 328-8018
cwvanderbusch@nd.gov

Dave Hvinden
Field Supervisor
Bismarck
(701) 391-7181
dhvinden@nd.gov

Rick Hutchens Dickinson District Supervisor (701) 290-7425 rhutchens@nd.gov John Axtman
Williston District Supervisor
(701) 770-2564
jaxtman@nd.gov

Bob Garbe Minot District Supervisor (701) 720-3262 bgarbe@nd.gov



October 19, 2016

Mr. Cody VanderBusch Reclamation Specialist NDIC Oil and Gas Division 600 East Boulevard Avenue Dept. 405 Bismarck, ND 58505-0840

Office 701-328-8020 Cell 701-391-1959

Re: Corrective Action Plan

NDIC 1358-9

S½SW¼, NE¼SW¼, NW¼SW¼ Less .12, .11, .23 & .43 Acres of S3-T144 N-R98W

Dunn County, North Dakota Terracon Project No. M1167113

Dear Mr. VanderBusch:

Terracon Consultants, Inc. (Terracon) appreciates the opportunity to submit the enclosed Corrective Action Plan (CAP) for the above-referenced site. The following sections provide an outline of the project, Terracon's CAP scope of services, including schedule, and our estimated fee.

## 1.0 PROJECT INFORMATION

Terracon understands the North Dakota Industrial Commission Oil and Gas Division (NDIC) has identified the site located approximately in the S½SW¼, NE¼SW¼, NW¼SW¼ Less .12, .11, .23 & .43 Acres of Section 3 (S3), Township 144 North (T144N), Range 98 West (R98W) in Dunn County, North Dakota with groundwater emanating along the annulus of abandoned boreholes causing surface impacts. Terracon further understands the boreholes are located on a parcel of land owned by Mr. Monte Schmalz. The location of the site and indications of the abandoned boreholes are depicted on Exhibits 1 and 2. Terracon understands up to three boreholes require plugging.

If our understanding of the current site conditions is not correct, or if you have additional useful information, please let us know as soon as possible.



Terracon Consultants, Inc. 860 9th Street NE Unit K, West Fargo, ND 58078 P 701-282-9633 F 701-282-9635 terracon.com

NDIC Oil and Gas Division • Dunn County, North Dakota October 19, 2016 • Terracon Project No. PM1167113



# 2.0 COMITTMENT TO SAFETY

Terracon has a 100% commitment to the safety of its employees. As such, and in accordance with our *Incident and Injury Free*® safety culture, Terracon will develop a health and safety plan in conjunction with Pre-Task Planning to be used by our personnel during field services. Prior to commencement of on-site activities, Terracon will hold a meeting to review health and safety needs for this specific project. At this time, we anticipate performing fieldwork in a United States Environmental Protection Agency (USEPA) Level D work uniform consisting of hard hats, safety glasses, protective gloves, reflective vests, and steel-toed boots. It may become necessary to upgrade this level of protection, at additional cost, while sampling activities are being conducted in the event that petroleum or chemical constituents are encountered in soils or groundwater that present an increased risk for personal exposure.

# 3.0 SCOPE OF SERVICES

The objective of the CAP is to seal the abandoned boreholes in accordance with North Dakota Department of Health (NDDoH) water well abandonment guidelines outlined in Article 33-18 of the North Dakota Administrative Code by restoring, as far as possible, the geological conditions which existed before the borehole was drilled. The desired product for this CAP is to decommission the boreholes to eliminate surficial physical hazards, prevent contamination of groundwater, maintain aquifer pressure head, prevent intermingling of desirable and undesirable waters, and eliminate the possibility the borehole will be used for purposes other than intended.

Following receipt of your executed Task Order and no later than 48 hours prior to intrusive activities, Terracon will contact North Dakota One Call to arrange for identification of underground utility locations at the above referenced site.

# 3.1 Location

Terracon will locate each borehole with a preliminary search using visual inspection and physical evidence prior to using excavation equipment. Excavation will be the final procedure used to verify the location of the borehole. Excavation may be accomplished by shovel or larger equipment such as a backhoe or hydro vacuum trucks depending on success in finding the proximity of the initial site of excavation to where the borehole is discovered or excavation ceases.

# 3.2 Plugging Procedure

Each borehole will be made free of all loose material that could cause bridging during decommissioning by over-drilling using solid/hollow stem auger or air/mud rotary drilling techniques.

NDIC Oil and Gas Division • Dunn County, North Dakota October 19, 2016 • Terracon Project No. PM1167113



If water is present, the water in the borehole will be disinfected to 100 parts per million (ppm) chlorine concentration. A 100 ppm chlorine concentration will require two pounds of laundry bleach or 1.2 pounds of calcium hypochlorite per one thousand gallons of water.

Following completion of disinfecting activities, the borehole will be filled with an appropriate plugging material to a depth not less than three feet below grade surface. Neat cement or a cement/bentonite mixture may be used throughout the entire length of the borehole. Grout will be injected at the bottom of the hole using a pressure grouting technique or gravity-fed with a tremie pipe forcing grout and fluids present upwards. This will be done in one continuous operation in such a fashion as to prevent any voids or air pockets from forming; side-discharge *tremie* pipe will be placed in the hole and slowly pulled up as the grout reaches the bottom of the *tremie* pipe. Concrete or topsoil will be used as a cap for the remainder of the borehole to the surface.

Cuttings from the drilling operations will be thin spread on the site.

# 3.3 Preparation of Report

Upon completion of site activities, a report will be prepared and submitted to NDIC that will include the following:

- Site plan showing pertinent site features;
- Decommissioning date;
- Personnel on hand;
- Procedures used in the field;
- Plugging materials used;
- Measurements made, depths encountered, fluids pumped,
- Analytical laboratory results;
- Field location of the borehole;
- Water quality analyses results, if any; and,
- Recommendations concerning further action, if necessary.

Terracon is prepared to commence work on this project following notification to proceed. We anticipate completing the field activities in approximately two days per borehole. The report will be available approximately ten business days upon returning from the site. This written report will reflect results, findings, and recommendations, and, as such, will take precedence over any verbal reports that Terracon personnel may have provided. The analysis, comments, and recommendations presented in the written report will be based on the information collected as discussed in this work plan.

NDIC Oil and Gas Division • Dunn County, North Dakota October 19, 2016 • Terracon Project No. PM1167113



# 3.4 General Considerations and Limitations

Terracon's services will be performed in a manner consistent with generally accepted practices of the environmental profession. Terracon makes no warranties, expressed or implied, regarding its services, findings, conclusions or recommendations. Please note that Terracon does not warrant the work of laboratories, regulatory agencies or other third parties supplying information used in the preparation of the report. These CAP services will be performed in accordance with the scope of work agreed with you, our client, as set forth in this work plan.

Findings, conclusions, and recommendations resulting from these services will be based upon information derived from on-site activities and other services performed under this scope of work; such information is subject to change over time. Certain indicators of the presence of hazardous substances, petroleum products, or other constituents may have been latent, inaccessible, unobservable, non-detectable, or not present during these services, and we cannot represent that the site contains no hazardous substances, toxic substances, petroleum products, or other latent conditions beyond those identified during this CAP. Subsurface conditions may vary from those encountered at specific borings or wells or during other surveys, tests, assessments, investigations or exploratory services; the data, interpretations, findings and our recommendations are based solely upon data obtained at the time and within the scope of these services.

# 4.0 COMPENSATION

The Scope of Services outlined in this work plan will be performed on a time and materials basis estimated at \$38,750.00. Do to the fact that there are several unknowns associated with regard to the availability of groundwater and borehole depth at the site, a 20% contingency of \$7,750.00 has been added to the total cost. If, as a result of these services, additional work is required outside the scope of this work plan, you will be contacted, and upon request, proposed costs for additional work will be provided if costs are estimated to exceed \$46,500.00 (20% contingency). Client authorization will be obtained prior to commencement of any additional work outside the scope of this work plan.

NDIC Oil and Gas Division • Dunn County, North Dakota October 19, 2016 • Terracon Project No. PM1167113



ESTIMATED COSTS				
Consulting Costs (includes project management, travel and field services, and report preparation)	\$ 7,500.00			
Drilling Services (includes over-drilling, disinfecting, and plugging three boreholes to maximum depth up to 200') and Equipment Mobilization (one trip)	\$ 20,750.00			
Location and Excavation Services (includes landscaping repair)	\$ 5,500.00			
Expenses	\$ 5,000.00			
Estimated Cost	\$38,750.00			
20% Contingency	\$7,750.00			
Total Estimated Cost	\$46,500.00			

Subcontractor and other direct costs include a 15% handling fee. The project cost summary is based on the scope of services outlined in this work plan. This work plan and cost estimate were prepared based on the following assumptions:

- NDIC will provide to Terracon, prior to mobilization, legal right of entry to the site (and other areas if required) to conduct the scope of services.
- NDIC will notify Terracon, prior to mobilization, of any restrictions, special site access requirements, or known potentially hazardous conditions at the site (e.g., hazardous materials or processes, specialized protective equipment requirements, unsound structural conditions, etc.).
- The estimated cost assumes that the proposed scope of work can be completed during two mobilizations due to unknowns.
- Utilities on private land that are not located by public companies will be located by property owner/operator.
- Work can be performed during normal business hours (Monday through Friday, 7:00 am to 7:00 pm).
- Traffic control services are not required.
- The site is readily accessible by track-mounted drill rig.
- Transportation and disposal of removed soil cuttings and/or development water and other waste materials are out-of-scope services and not included in this proposal.

If any of these assumptions or conditions are not accurate or change during the project, the stated fee is subject to change. Please contact us immediately if you are aware of any inaccuracies in these assumptions and conditions, so that we may revise the work plan or fee.

NDIC Oil and Gas Division • Dunn County, North Dakota October 19, 2016 • Terracon Project No. PM1167113



# 5.0 GENERAL COMMENTS

The proposed scope of work will be completed under the existing Contract dated September 1, 2015 between Terracon and the State of North Dakota. This work plan is valid for 60 days from the date of this work plan. We appreciate the opportunity to provide this proposal and look forward to working with you on this project. If this work plan meets with your approval, please sign the attached Task Order and return a copy to our office via email, fax 701-282-9635, or mail to our Fargo office.

If you should have any questions or comments regarding this proposal, please contact either of the undersigned.

Principal

Sincerely,

Terracon Consultants, Inc.

Leif H. Schonteich

**Environmental Department Manager** 

Attachment: Task Order

Exhibit 1 – Topographic Map Exhibit 2 – Site Diagram

Responsive Resourceful Reliable



Reference Number: M1167113

### **MASTER SERVICES AGREEMENT**

### **TASK ORDER**

This **TASK ORDER** is issued under the **MASTER SERVICES AGREEMENT** (dated 09/01/2015, agreement reference number 110.7-15-004) between State of North Dakota ("Client") and Terracon Consultants, Inc. ("Consultant") for Services to be provided by Consultant for Client on the Borehole Sealing project ("Project"), as described in the Project Information section of the Consultant's Task Order Proposal dated 10/19/2016 ("Task Order Proposal") unless the Project is otherwise described below or in Exhibit A to this Task Order (which section or Exhibit are incorporated into this Task Order). This Task Order is incorporated into and part of the Master Services Agreement.

### 1. Project Information

See Corrective Action Plan (Terracon Project No. M1167113) dated October 19, 2016.

2. Scope of Services The scope of Services to be provided under this Task Order are described in the Scope of Services section of the Consultant's Task Order Proposal, unless Services are otherwise described below or in Exhibit B to this Task Order.

See Corrective Action Plan (Terracon Project No. M1167113) dated October 19, 2016.

3. Compensation Client shall pay compensation for the Services performed at the fees stated in the Task Order Proposal unless fees are otherwise stated below or in Exhibit C to this Task Order.

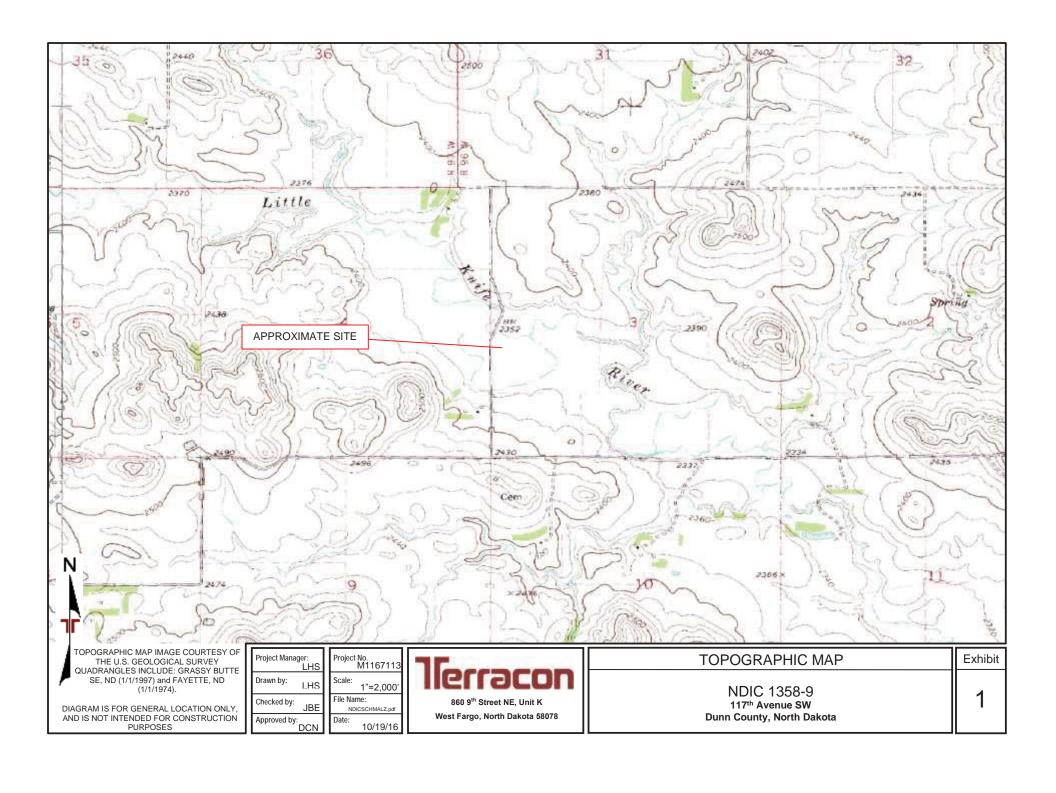
See Corrective Action Plan (Terracon Project No. M1167113) dated October 19, 2016.

All terms and conditions of the **Master Services Agreement** shall continue in full force and effect. This Task Order is accepted and Consultant is authorized to proceed.

Consultant:	Terracory Corrisivitalnts/Inc/	Client:	State of North Dakota	
By:	Lug 17. Schooleeld Date: 10/19/2016	By:	Date:	
Name/Title:	Leif H. Schonteich, CSP / Environmental	Name/Title:	Cody VanderBusch / Reclamation Specialist	
rvanie/ nite.	Department Manager			
Address:	860 9th St. NE Unit K	Address:	600 East Boulevard Avenue, Dept. 012 14th	
Address. 880 4th St. NE Offit K			Floor Capitol Tower	
	West Fargo, ND 58078		Bismarck, ND 58505-0310	
Phone:	(701) 282-9633 Fax: (701) 282-9635	Phone:	(701) 328-8020 Fax:	
Email:	Leif.Schonteich@terracon.com	Email:	cwvanderbusch@nd.gov	

Reference Number: M1167113

Page 1 of 1 Rev. 8-12



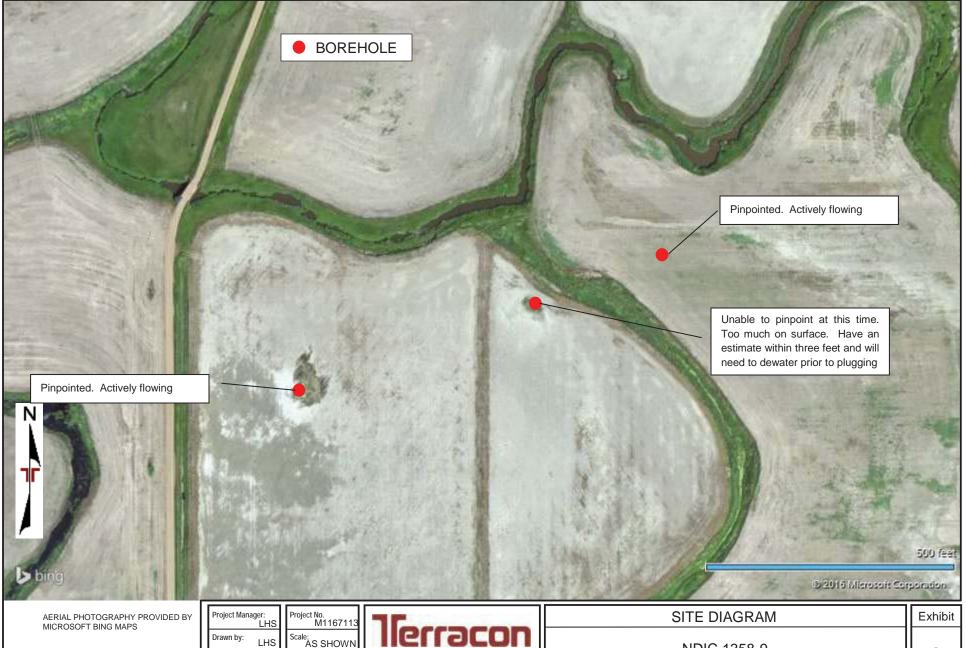


DIAGRAM IS FOR GENERAL LOCATION ONLY, AND IS NOT INTENDED FOR CONSTRUCTION PURPOSES

Drawn by:

LHS Checked by: Approved by: DCN

File Name: NDICSCHMALZ.pdf Date: 10/19/16

860 9th Street NE, Unit K West Fargo, North Dakota 58078

NDIC 1358-9 117th Avenue SW **Dunn County, North Dakota**